



| CONTACT INFORMATION  |  |  |
|--|--|--|
| Name Thomas P. DURT<br>24 Blue Heron PT RD<br>Community (if applicable) HHT SC 29928 | Address  City/Zip  Phone 843-816-0091  Email—TDChref-888 GMAI. Com   |  |
| Community (if applicable)  Community (if applicable)                                 | Address TO DE Control of the Control |  |
| Name Bedy McGo-kendele CHRIS MGARENDAIE  | Address City/Zip   |  |
| 32Bhe Heron 177  | Phone Email Crmc 2009 @ gmail. com   |  |
| Name William V. Godfrey  | Address City/Zip   |  |
| Continuity (ii applicable)   | Phone Email  |  |

| For Office Use Only: | # | of # |
|----------------------|---|------|
| Entered into DB on   |   | by   |





| CONTACT INFOR                              | CONTACT INFORMATION                                |  |  |  |  |  |
|--|--|--|--|--|--|--|
| Name KEN TURNER                            | Address 17 BIUE HETON City/Zip HHT                 |  |  |  |  |  |
| Community (if applicable) BLOE HERON DT    | Phone 342-3818<br>Email 17BLUE CHANGRAY, COM       |  |  |  |  |  |
| Name Marty Pauls                           | Address 18 Blue 1-kevon PT City/Zip HHI, SC 29926  |  |  |  |  |  |
| Community (if applicable) Oluc Heron Pt    | Phone 843-342-6701<br>Email miskig Voadrunner. Com |  |  |  |  |  |
| Name CLAUDE CARSON                         | Address 14 BLUE A P City/Zip HLT. 5C 29928         |  |  |  |  |  |
| Community (if applicable)                  | Phone 🔿 Email                                      |  |  |  |  |  |
| Name Roy & SANDRA PENWELL                  | Address DL BLUE HERON PT Rd.  City/Zip 17+1        |  |  |  |  |  |
| Community (if applicable) BLUE HERON POINT | Phoné 987 545 5377 Email WNDSWPTI DEARTHLINK, NET, |  |  |  |  |  |

| For Office Use Only: | # | of # |  |
|----------------------|---|------|--|
| Entered into DB on   |   | by   |  |







| CONTACT INFOR   | RMATION   |
|---|---|
| Name Rick Caporale  Community (if applicable) Sff. County Council | Address City/Zip Phone Email  |
| Name Link Mores  Community (if applicable) BM from A              | Address City/Zip Phone Email  |
| Name Rich + Lil Regam  Community (if applicable) 20 Blue Heron    | Address 20 Blue Heron  City/Zip Hilten Head SC 29926  Phone 843 681 5092  Email RILITI @ ACL. Com |
| Name Jamie - Jim Drury Community (if applicable)  Blue Heron Pt   | Address 12 Blue Heron  City/Zip 14 H SC 29928  Phone 681 2320  Email jenjim 1 @ hargraye Com      |

| For Office Use Only: | # | of# |
|----------------------|---|-----|
| Entered into DB on   |   | by  |





| CONTACT INFOR  | MATION  |
|--|---|
| Name Tami Jan behalf of Brian Hover Community (if applicable) Blue Heran Pt          | Address 21 Blue Heron Pt<br>City/Zip Hilton Head, SC 29926<br>Phone 843-681-6546<br>Email tamijo 1104@ qmail.com  |
| Name Don + Andrea Former  Community (if applicable) BLUE Herron PT.                  | Address 24 BUVE HEVERN PF<br>City/Zip HILTON Head, SC 29926<br>Phone 843-681-3908<br>Email acdoc 1 @ hargray. Com |
| Name Antonio Shuler  Community (if applicable) 5000000000000000000000000000000000000 | Address City/Zip Phone Email  |
| Name Community (if applicable)   | Address City/Zip Phone Email  |

| For Office Use Only: | # | of # |  |
|----------------------|---|------|--|
| Entered into DB on   |   | by   |  |



Entered into DB on \_\_\_\_\_\_ by \_\_\_\_

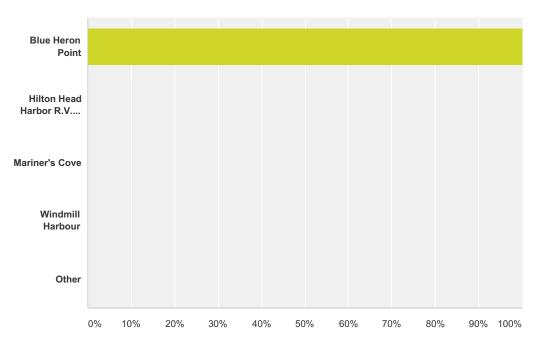




| CONTACT INFORMATION                        |  |  |  |  |
|--|--|--|--|--|
| Name WENDELL MILLIGAN                      | Address City/Zip   |  |  |  |
| Community (if applicable) SCDOT            | Phone Email  |  |  |  |
| Name Rob Moore                             | Address 10 Bluttern Pf. City/Zip HHI 29926               |  |  |  |
| Community (if applicable) 10 Blue Heron Pt | Phone 843-384-5118 Email Rob Moore Charterpore realty-10 |  |  |  |
| Name                                       | Address City/Zip   |  |  |  |
| Community (if applicable)                  | Phone Email  |  |  |  |
| Name                                       | Address City/Zip   |  |  |  |
| Community (if applicable)                  | Phone Email  |  |  |  |
|  | For Office Use Only: # of #                              |  |  |  |

### Q1 Please select the community where you currently reside.



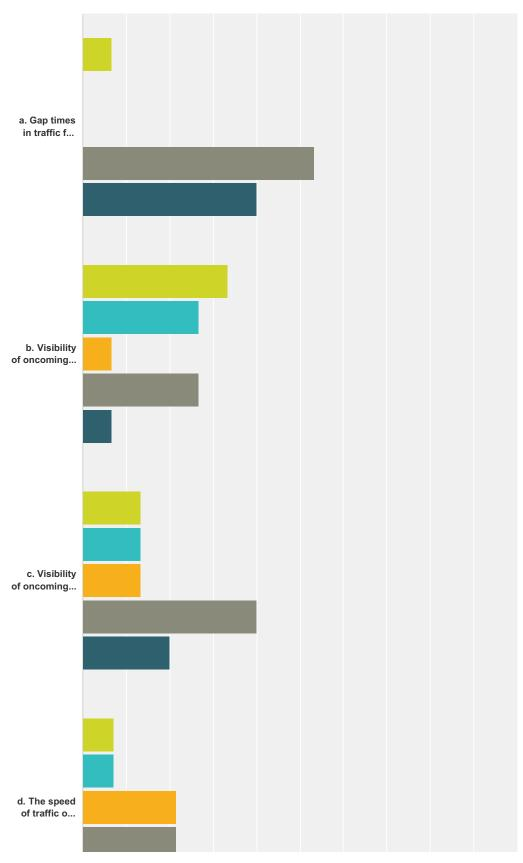


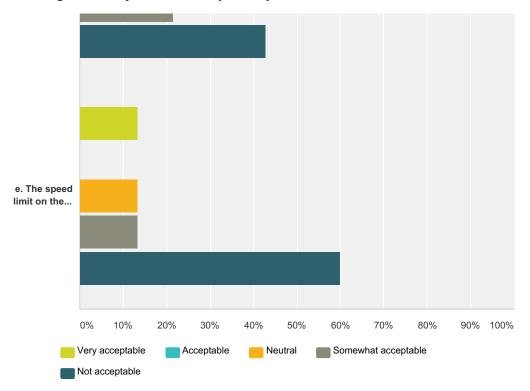
| Answer Choices                 | Responses |    |
|--------------------------------|-----------|----|
| Blue Heron Point               | 100.00%   | 15 |
| Hilton Head Harbor R.V. Resort | 0.00%     | 0  |
| Mariner's Cove                 | 0.00%     | 0  |
| Windmill Harbour               | 0.00%     | 0  |
| Other                          | 0.00%     | 0  |
| otal                           |           | 15 |

| # | Other                   | Date |
|---|-------------------------|------|
|   | There are no responses. |      |

### Q2 How satisfied are you with the following conditions:

Answered: 15 Skipped: 0

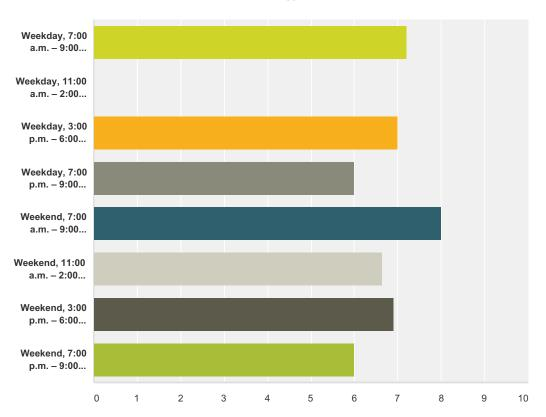




|  | Very acceptable | Acceptable | Neutral | Somewhat acceptable | Not acceptable | Total |
|--|-----------------|------------|---------|---------------------|----------------|-------|
| a. Gap times in traffic flow (Gap times refer to the amount of time between cars | 6.67%           | 0.00%      | 0.00%   | 53.33%              | 40.00%         |       |
| traveling on US 278 for a vehicle to cross/turn into the flow of traffic safely) | 1               | 0          | 0       | 8                   | 6              | 15    |
| b. Visibility of oncoming traffic from left                                      | 33.33%          | 26.67%     | 6.67%   | 26.67%              | 6.67%          |       |
|  | 5               | 4          | 1       | 4                   | 1              | 15    |
| c. Visibility of oncoming traffic from right                                     | 13.33%          | 13.33%     | 13.33%  | 40.00%              | 20.00%         |       |
|  | 2               | 2          | 2       | 6                   | 3              | 1     |
| d. The speed of traffic on US 278  | 7.14%           | 7.14%      | 21.43%  | 21.43%              | 42.86%         |       |
|  | 1               | 1          | 3       | 3                   | 6              | 14    |
| e. The speed limit on the J. Wilton Graves Bridge over Mackay Creek              | 13.33%          | 0.00%      | 13.33%  | 13.33%              | 60.00%         |       |
|  | 2               | 0          | 2       | 2                   | 9              | 1     |

# Q3 What time of day do you experience the most problems when turning in and out your community? (Please rank your top 3 – "1" being the time of day you have the most difficulty)

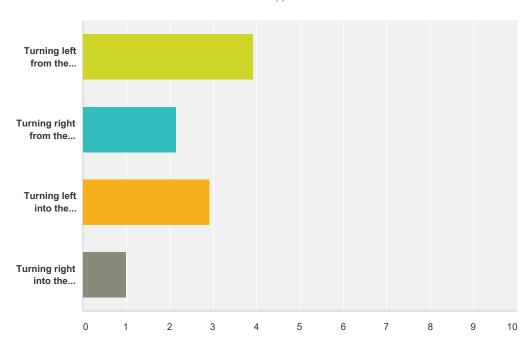
Answered: 14 Skipped: 1



|                                 | 1       | 2      | 3       | 4      | 5     | 6     | 7     | 8     | Total | Score |
|---------------------------------|---------|--------|---------|--------|-------|-------|-------|-------|-------|-------|
| Weekday, 7:00 a.m. – 9:00 a.m.  | 50.00%  | 21.43% | 28.57%  | 0.00%  | 0.00% | 0.00% | 0.00% | 0.00% |       |       |
|                                 | 7       | 3      | 4       | 0      | 0     | 0     | 0     | 0     | 14    | 7.21  |
| Weekday, 11:00 a.m. – 2:00 p.m. | 0.00%   | 0.00%  | 0.00%   | 0.00%  | 0.00% | 0.00% | 0.00% | 0.00% |       |       |
|                                 | 0       | 0      | 0       | 0      | 0     | 0     | 0     | 0     | 0     | 0.00  |
| Weekday, 3:00 p.m. – 6:00 p.m.  | 12.50%  | 75.00% | 12.50%  | 0.00%  | 0.00% | 0.00% | 0.00% | 0.00% |       |       |
|                                 | 1       | 6      | 1       | 0      | 0     | 0     | 0     | 0     | 8     | 7.00  |
| Weekday, 7:00 p.m. – 9:00 p.m.  | 0.00%   | 0.00%  | 100.00% | 0.00%  | 0.00% | 0.00% | 0.00% | 0.00% |       |       |
|                                 | 0       | 0      | 1       | 0      | 0     | 0     | 0     | 0     | 1     | 6.00  |
| Weekend, 7:00 a.m. – 9:00 a.m.  | 100.00% | 0.00%  | 0.00%   | 0.00%  | 0.00% | 0.00% | 0.00% | 0.00% |       |       |
|                                 | 1       | 0      | 0       | 0      | 0     | 0     | 0     | 0     | 1     | 8.0   |
| Weekend, 11:00 a.m. – 2:00 p.m. | 12.50%  | 37.50% | 50.00%  | 0.00%  | 0.00% | 0.00% | 0.00% | 0.00% |       |       |
|                                 | 1       | 3      | 4       | 0      | 0     | 0     | 0     | 0     | 8     | 6.6   |
| Weekend, 3:00 p.m. – 6:00 p.m.  | 40.00%  | 20.00% | 30.00%  | 10.00% | 0.00% | 0.00% | 0.00% | 0.00% |       |       |
|                                 | 4       | 2      | 3       | 1      | 0     | 0     | 0     | 0     | 10    | 6.9   |
| Weekend, 7:00 p.m. – 9:00 p.m.  | 0.00%   | 0.00%  | 100.00% | 0.00%  | 0.00% | 0.00% | 0.00% | 0.00% |       |       |
|                                 | 0       | 0      | 1       | 0      | 0     | 0     | 0     | 0     | 1     | 6.0   |

# Q4 Which of the following movements on US 278 do you encounter the most difficulty? (Please rank your top 3 – "1" being the movement you have the most difficulty)

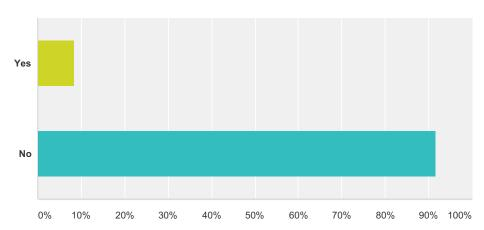
Answered: 14 Skipped: 1



|                                     | 1      | 2      | 3      | 4       | Total | Score |
|-------------------------------------|--------|--------|--------|---------|-------|-------|
| Turning left from the neighborhood  | 92.86% | 7.14%  | 0.00%  | 0.00%   |       |       |
|                                     | 13     | 1      | 0      | 0       | 14    | 3.93  |
| Turning right from the neighborhood | 0.00%  | 14.29% | 85.71% | 0.00%   |       |       |
|                                     | 0      | 2      | 12     | 0       | 14    | 2.14  |
| Turning left into the neighborhood  | 7.14%  | 78.57% | 14.29% | 0.00%   |       |       |
|                                     | 1      | 11     | 2      | 0       | 14    | 2.93  |
| Turning right into the neighborhood | 0.00%  | 0.00%  | 0.00%  | 100.00% |       |       |
|                                     | 0      | 0      | 0      | 1       | 1     | 1.00  |

### Q5 Are you in favor of closing median crossovers?

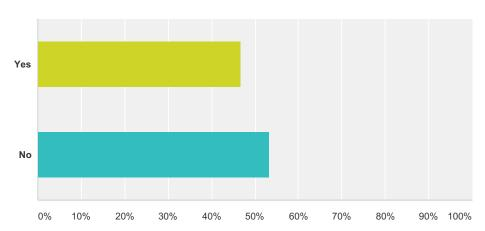




| Answer Choices | Responses        |
|----------------|------------------|
| Yes            | 8.33%            |
| No             | <b>91.67%</b> 11 |
| Total          | 12               |

# Q6 Would you like to have a dedicated pedestrian and bike pathway along US 278?

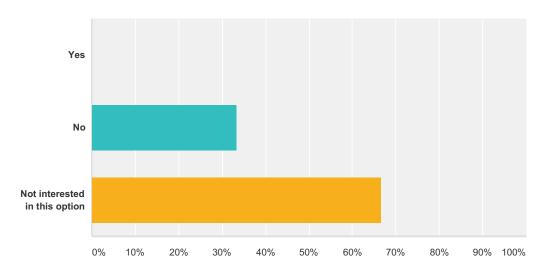




| Answer Choices | Responses       |
|----------------|-----------------|
| Yes            | <b>46.67%</b> 7 |
| No             | <b>53.33%</b> 8 |
| Total          | 15              |

# Q7 If you are a resident of Windmill Harbour – Do you support the Windmill Harbour Neighborhood Association providing property for use as an access easement?

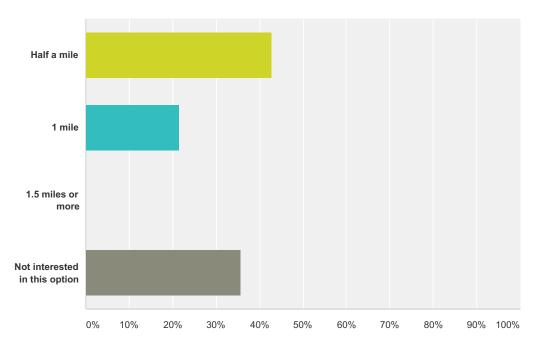
Answered: 3 Skipped: 12



| Answer Choices                | Responses       |
|-------------------------------|-----------------|
| Yes                           | <b>0.00%</b> 0  |
| No                            | <b>33.33%</b> 1 |
| Not interested in this option | <b>66.67%</b> 2 |
| Total                         | 3               |

# Q8 How far are you willing to travel to make only right hand turns into or out of your community?

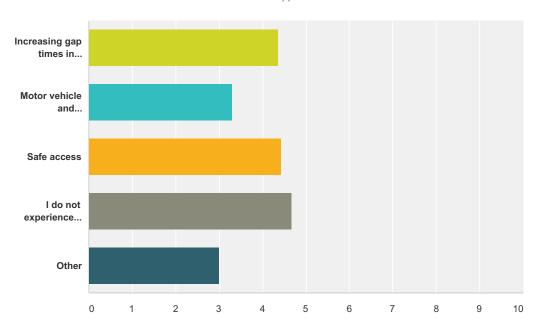




| Answer Choices                | Responses       |
|-------------------------------|-----------------|
| Half a mile                   | <b>42.86%</b> 6 |
| 1 mile                        | <b>21.43%</b> 3 |
| 1.5 miles or more             | 0.00%           |
| Not interested in this option | <b>35.71%</b> 5 |
| Total                         | 14              |

# Q9 Which of the following traffic issues on Jenkins Island is most important to you? (Please rank your top 3 – "1" being the most important)

Answered: 14 Skipped: 1



|   | 1      | 2      | 3       | 4     | 5     | Total | Score |
|---|--------|--------|---------|-------|-------|-------|-------|
| Increasing gap times in traffic on US 278 to accommodate turns through the crossovers | 45.45% | 45.45% | 9.09%   | 0.00% | 0.00% |       |       |
| and add provision for pedestrian and bike   | 5      | 5      | 1       | 0     | 0     | 11    | 4.36  |
| Motor vehicle and bike/pedestrian movement  | 0.00%  | 28.57% | 71.43%  | 0.00% | 0.00% |       |       |
|   | 0      | 2      | 5       | 0     | 0     | 7     | 3.29  |
| Safe access   | 58.33% | 25.00% | 16.67%  | 0.00% | 0.00% |       |       |
|   | 7      | 3      | 2       | 0     | 0     | 12    | 4.42  |
| I do not experience problems with traffic on Jenkins Island.                          | 66.67% | 33.33% | 0.00%   | 0.00% | 0.00% |       |       |
|   | 2      | 1      | 0       | 0     | 0     | 3     | 4.67  |
| Other   | 0.00%  | 0.00%  | 100.00% | 0.00% | 0.00% |       |       |
|   | 0      | 0      | 1       | 0     | 0     | 1     | 3.00  |

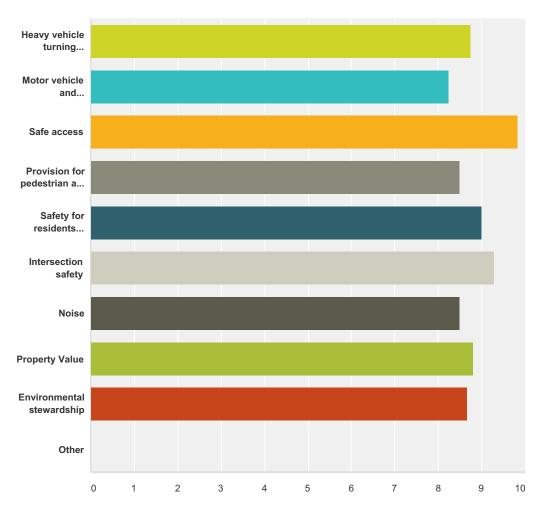
# Q10 If you chose "other" above, please provide a description of the traffic issue.

Answered: 1 Skipped: 14

| # | Responses            | Date              |
|---|----------------------|-------------------|
| 1 | BETTER SPEED CONTROL | 8/4/2015 11:00 AM |

#### Q11 When evaluating a solution, which of the following issues are the most important to you? (Please rank your top 3 – "1" being the most important)





|                                   | 1      | 2      | 3      | 4     | 5     | 6     | 7     | 8     | 9     | 10    | Total | Score |
|-----------------------------------|--------|--------|--------|-------|-------|-------|-------|-------|-------|-------|-------|-------|
| Heavy vehicle turning movements   | 25.00% | 25.00% | 50.00% | 0.00% | 0.00% | 0.00% | 0.00% | 0.00% | 0.00% | 0.00% |       |       |
| and accommodations                | 1      | 1      | 2      | 0     | 0     | 0     | 0     | 0     | 0     | 0     | 4     | 8.75  |
| Motor vehicle and bike/pedestrian | 0.00%  | 25.00% | 75.00% | 0.00% | 0.00% | 0.00% | 0.00% | 0.00% | 0.00% | 0.00% |       |       |
| movement                          | 0      | 1      | 3      | 0     | 0     | 0     | 0     | 0     | 0     | 0     | 4     | 8.25  |
| Safe access                       | 83.33% | 16.67% | 0.00%  | 0.00% | 0.00% | 0.00% | 0.00% | 0.00% | 0.00% | 0.00% |       |       |
|                                   | 5      | 1      | 0      | 0     | 0     | 0     | 0     | 0     | 0     | 0     | 6     | 9.83  |
| Provision for pedestrian and bike | 0.00%  | 50.00% | 50.00% | 0.00% | 0.00% | 0.00% | 0.00% | 0.00% | 0.00% | 0.00% |       |       |
|                                   | 0      | 1      | 1      | 0     | 0     | 0     | 0     | 0     | 0     | 0     | 2     | 8.50  |
| Safety for residents within your  | 33.33% | 33.33% | 33.33% | 0.00% | 0.00% | 0.00% | 0.00% | 0.00% | 0.00% | 0.00% |       |       |
| neighborhood                      | 2      | 2      | 2      | 0     | 0     | 0     | 0     | 0     | 0     | 0     | 6     | 9.00  |
| Intersection safety               | 40.00% | 50.00% | 10.00% | 0.00% | 0.00% | 0.00% | 0.00% | 0.00% | 0.00% | 0.00% |       |       |
|                                   | 4      | 5      | 1      | 0     | 0     | 0     | 0     | 0     | 0     | 0     | 10    | 9.30  |

#### Jenkins Island Access Management Project Community Survey

#### SurveyMonkey

| Noise                     | 0.00%  | 50.00% | 50.00% | 0.00% | 0.00% | 0.00% | 0.00% | 0.00% | 0.00% | 0.00% |   |      |
|---------------------------|--------|--------|--------|-------|-------|-------|-------|-------|-------|-------|---|------|
|                           | 0      | 1      | 1      | 0     | 0     | 0     | 0     | 0     | 0     | 0     | 2 | 8.50 |
| Property Value            | 20.00% | 40.00% | 40.00% | 0.00% | 0.00% | 0.00% | 0.00% | 0.00% | 0.00% | 0.00% |   |      |
|                           | 1      | 2      | 2      | 0     | 0     | 0     | 0     | 0     | 0     | 0     | 5 | 8.80 |
| Environmental stewardship | 33.33% | 0.00%  | 66.67% | 0.00% | 0.00% | 0.00% | 0.00% | 0.00% | 0.00% | 0.00% |   |      |
|                           | 1      | 0      | 2      | 0     | 0     | 0     | 0     | 0     | 0     | 0     | 3 | 8.67 |
| Other                     | 0.00%  | 0.00%  | 0.00%  | 0.00% | 0.00% | 0.00% | 0.00% | 0.00% | 0.00% | 0.00% |   |      |
|                           | 0      | 0      | 0      | 0     | 0     | 0     | 0     | 0     | 0     | 0     | 0 | 0.00 |

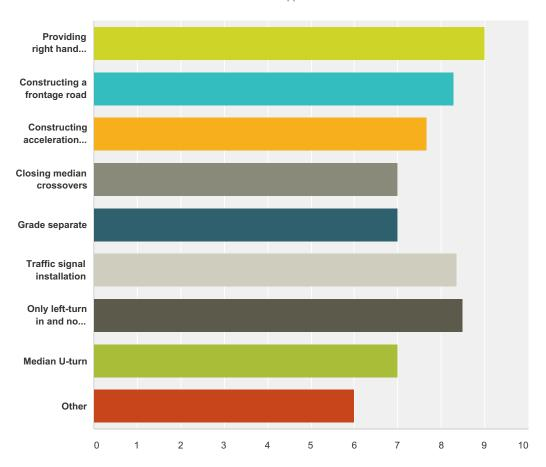
# Q12 If you chose "other" above, please provide a description of the issue as it relates to the solution.

Answered: 0 Skipped: 15

| # | Responses               | Date |
|---|-------------------------|------|
|   | There are no responses. |      |

# Q13 Of the following solutions, which addresses your traffic concerns?(Please rank your top 3 – "1" being the solution that best addresses your traffic concerns)

Answered: 12 Skipped: 3



|   | 1       | 2      | 3       | 4     | 5     | 6     | 7     | 8     | 9     | Total | Score |
|---|---------|--------|---------|-------|-------|-------|-------|-------|-------|-------|-------|
| Providing right hand turns for entrance     | 100.00% | 0.00%  | 0.00%   | 0.00% | 0.00% | 0.00% | 0.00% | 0.00% | 0.00% |       |       |
| and exit to/from communities                | 3       | 0      | 0       | 0     | 0     | 0     | 0     | 0     | 0     | 3     | 9.00  |
| Constructing a frontage road                | 42.86%  | 42.86% | 14.29%  | 0.00% | 0.00% | 0.00% | 0.00% | 0.00% | 0.00% |       |       |
|   | 3       | 3      | 1       | 0     | 0     | 0     | 0     | 0     | 0     | 7     | 8.29  |
| Constructing acceleration/deceleration      | 0.00%   | 66.67% | 33.33%  | 0.00% | 0.00% | 0.00% | 0.00% | 0.00% | 0.00% |       |       |
| lanes                                       | 0       | 2      | 1       | 0     | 0     | 0     | 0     | 0     | 0     | 3     | 7.67  |
| Closing median crossovers                   | 0.00%   | 0.00%  | 100.00% | 0.00% | 0.00% | 0.00% | 0.00% | 0.00% | 0.00% |       |       |
|   | 0       | 0      | 2       | 0     | 0     | 0     | 0     | 0     | 0     | 2     | 7.00  |
| Grade separate                              | 0.00%   | 0.00%  | 100.00% | 0.00% | 0.00% | 0.00% | 0.00% | 0.00% | 0.00% |       |       |
|   | 0       | 0      | 1       | 0     | 0     | 0     | 0     | 0     | 0     | 1     | 7.00  |
| Traffic signal installation                 | 45.45%  | 45.45% | 9.09%   | 0.00% | 0.00% | 0.00% | 0.00% | 0.00% | 0.00% |       |       |
|   | 5       | 5      | 1       | 0     | 0     | 0     | 0     | 0     | 0     | 11    | 8.36  |
| Only left-turn in and no left-turn out from | 50.00%  | 50.00% | 0.00%   | 0.00% | 0.00% | 0.00% | 0.00% | 0.00% | 0.00% |       |       |
| communities                                 | 1       | 1      | 0       | 0     | 0     | 0     | 0     | 0     | 0     | 2     | 8.50  |

#### Jenkins Island Access Management Project Community Survey

#### SurveyMonkey

| Median U-turn | 0.00% | 0.00% | 100.00% | 0.00%   | 0.00% | 0.00% | 0.00% | 0.00% | 0.00% |   |      |
|---------------|-------|-------|---------|---------|-------|-------|-------|-------|-------|---|------|
|               | 0     | 0     | 3       | 0       | 0     | 0     | 0     | 0     | 0     | 3 | 7.00 |
| Other         | 0.00% | 0.00% | 0.00%   | 100.00% | 0.00% | 0.00% | 0.00% | 0.00% | 0.00% |   |      |
|               | 0     | 0     | 0       | 1       | 0     | 0     | 0     | 0     | 0     | 1 | 6.00 |

# Q14 If you chose "other" above, please provide a description of the suggested solution.

Answered: 1 Skipped: 14

| # | Responses  | Date             |
|---|--|------------------|
| 1 | Reduce bridge speed to 45, like before & after. Ranks 1 - 3are a package | 8/2/2015 8:59 PM |

### Q15 Please provide any additional comments.

Answered: 7 Skipped: 8

| # | Responses  | Date               |
|---|--|--------------------|
| 1 | Traffic numbers have been flat for years along 278. Its safe to say we are not looking at increase numbers in 5-10 years. Accident and crash data appear to reflect safety is not a driving issue. Improving acceleration, line of site and de acceleration lanes or adding where none exists would certainly enhance existing safety. The rural nature of Pinckney, Hog and Jenkins islands as the gateway to HHI is what makes HHI special. Its what gives the millions of visitors annually the knowledge they have arrived at a unique destination and part of why they return. Respect of the salt marsh, and wildlife is why we are not Myrtle beach. No disrespect intended. Stacking in and out of WH is NEVER excessive, and non existent along the other two access points for BHP and HH Harbor. A solution looking for a problem has been forwarded by WH for years. | 8/13/2015 12:40 AM |
| 2 | I am nervous just about everyday turning out of our community. I am especially nervous for my wife turning into oncoming traffic with my three children.   | 8/3/2015 1:12 PM   |
| 3 | Not in favor of redirecting extensive traffic to north side of 278. Concerns about damage to marsh, noise and reduced property values on Blue heron, more severe with closeness to traffic   | 8/2/2015 9:08 PM   |
| 4 | Left turn in and out the main issue  | 7/31/2015 1:54 PM  |
| 5 | Heavy Sat/Sun traffic makes getting into and out of our street impossible, we are trapped in our street and lose one full day of every weekend?? This is killing our property values!and life values, we need gaps in the traffic not fancy traffic patterns. Gaps will allow normalcy to traffic flow without new construction  | 7/30/2015 9:46 PM  |
| 6 | There should be one light for both. During the hot season it would be nice if the sheriffs dept. takes action of all lights from Bluffton to Spanish Wells Rd. It all comes down to signs, Do not block intersections. cell number 843-816-0091  | 7/29/2015 1:50 PM  |
| 7 | Recommend extend "Old Bridge Road" past Windmill Harbor to stop light at Jenkins Island. Very much against traffice going to main land via under bridge and across wet lands to right turn onto 278. Dangerous!  | 7/29/2015 10:10 AM |

# Q16 Please provide your contact information.

Answered: 12 Skipped: 3

| Answer Choices                            | Responses |    |
|---|-----------|----|
| Name                                      | 100.00%   | 12 |
| Company                                   | 0.00%     | 0  |
| Property Address                          | 100.00%   | 12 |
| Mailing Address (if different than above) | 0.00%     | 0  |
| City/Town                                 | 91.67%    | 11 |
| State/Province                            | 100.00%   | 12 |
| ZIP/Postal Code                           | 100.00%   | 12 |
| Country                                   | 0.00%     | 0  |
| Email Address                             | 100.00%   | 12 |
| Phone Number                              | 0.00%     | 0  |

| #  | Name                    | Date               |
|----|-------------------------|--------------------|
| 1  | Rob Moore               | 8/13/2015 12:40 AM |
| 2  | KEN TURNER              | 8/4/2015 11:04 AM  |
| 3  | Tim Lucas               | 8/3/2015 1:12 PM   |
| 4  | Lori Lucas              | 8/3/2015 1:04 PM   |
| 5  | Jim & Jennie Drury      | 8/2/2015 9:08 PM   |
| 6  | Sandy Penwell           | 7/31/2015 4:28 PM  |
| 7  | Peter Bishop            | 7/31/2015 1:54 PM  |
| 8  | Tom morse               | 7/30/2015 9:46 PM  |
| 9  | Thomas P. Dury          | 7/29/2015 1:50 PM  |
| 10 | Martin Pauls            | 7/29/2015 11:35 AM |
| 11 | dinah morse             | 7/29/2015 11:15 AM |
| 12 | Joe Patton              | 7/29/2015 10:10 AM |
| #  | Company                 | Date               |
|    | There are no responses. |                    |
| #  | Property Address        | Date               |
| 1  | 10 Blue Heron Ponte     | 8/13/2015 12:40 AM |
| 2  | 17 BLUE HERON POINT     | 8/4/2015 11:04 AM  |
| 3  | 28 Blue Heron Pt.       | 8/3/2015 1:12 PM   |
| 4  | 28 Blue Heron Point     | 8/3/2015 1:04 PM   |
| 5  | 12 Blue Heron Pt.       | 8/2/2015 9:08 PM   |
| 6  | 22 Blue Heron Point     | 7/31/2015 4:28 PM  |
| 7  | 34 Blue Heron Point     | 7/31/2015 1:54 PM  |

|    |   | 2 32 · · · · · · · · · |
|----|---|------------------------|
| 8  | 19 Blue Heron pt.                         | 7/30/2015 9:46 PM      |
| 9  | 24 Blue Heron Pt. Rd                      | 7/29/2015 1:50 PM      |
| 10 | 18 Blue Heron Pt.                         | 7/29/2015 11:35 AM     |
| 11 | 19 blue heron pt                          | 7/29/2015 11:15 AM     |
| 12 | 36 Blue Heron Point                       | 7/29/2015 10:10 AM     |
| #  | Mailing Address (if different than above) | Date                   |
|    | There are no responses.                   |                        |
| #  | City/Town                                 | Date                   |
| 1  | ННІ                                       | 8/13/2015 12:40 AM     |
| 2  | HILTON HEAD IS.                           | 8/4/2015 11:04 AM      |
| 3  | Hilton Head Island                        | 8/3/2015 1:12 PM       |
| 4  | Hilton Head                               | 8/3/2015 1:04 PM       |
| 5  | Hilton Head                               | 8/2/2015 9:08 PM       |
| 6  | Hilton Head                               | 7/31/2015 1:54 PM      |
| 7  | нні                                       | 7/30/2015 9:46 PM      |
| 3  | ННІ                                       | 7/29/2015 1:50 PM      |
| 9  | Hilton Head Island                        | 7/29/2015 11:35 AM     |
| 10 | hilton head                               | 7/29/2015 11:15 AM     |
| 11 | Hilton Head                               | 7/29/2015 10:10 AM     |
| #  | State/Province                            | Date                   |
| 1  | sc  | 8/13/2015 12:40 AM     |
| 2  | South Carolina                            | 8/4/2015 11:04 AM      |
| 3  | sc  | 8/3/2015 1:12 PM       |
| 4  | sc  | 8/3/2015 1:04 PM       |
| 5  | SC  | 8/2/2015 9:08 PM       |
| 3  | S. C.                                     | 7/31/2015 4:28 PM      |
| 7  | sc  | 7/31/2015 1:54 PM      |
| 3  | SC  | 7/30/2015 9:46 PM      |
| 9  | SC  | 7/29/2015 1:50 PM      |
| 10 | South Carolina                            | 7/29/2015 11:35 AM     |
| 11 | sc  | 7/29/2015 11:15 AM     |
| 12 | sc  | 7/29/2015 10:10 AM     |
| #  | ZIP/Postal Code                           | Date                   |
| 1  | 29926                                     | 8/13/2015 12:40 AM     |
| 2  | 29926                                     | 8/4/2015 11:04 AM      |
| 3  | 29926                                     | 8/3/2015 1:12 PM       |
| 4  | 29926                                     | 8/3/2015 1:04 PM       |
| 5  | 29926                                     | 8/2/2015 9:08 PM       |
| 6  | 29926                                     | 7/31/2015 4:28 PM      |
| 7  | 29926                                     | 7/31/2015 1:54 PM      |
| 8  | 29926                                     | 7/30/2015 9:46 PM      |
|    |   |                        |

| #            | Phone Number                  | Date               |
|--------------|-------------------------------|--------------------|
| 12           | JDPatton@aol.com              | 7/29/2015 10:10 AM |
| 11           | dmorse19@gmail.com            | 7/29/2015 11:15 AM |
| 0            | mjjk1@roadrunner.com          | 7/29/2015 11:35 AM |
| )            | tdchief88@gmail.com           | 7/29/2015 1:50 PM  |
| 3            | dmorse19 @gmail.com           | 7/30/2015 9:46 PM  |
| 7            | prbishop8500@gmail.com        | 7/31/2015 1:54 PM  |
| 3            | wndswpt1@earthlink.net        | 7/31/2015 4:28 PM  |
| 5            | jenjim1@hargray.com           | 8/2/2015 9:08 PM   |
| 1            | loriklucas@gmail.com          | 8/3/2015 1:04 PM   |
| 3            | tim.p.lucas@gmail.com         | 8/3/2015 1:12 PM   |
| 2            | KKJT3@HARGRAY.COM             | 8/4/2015 11:04 AM  |
| 1            | robmoore@charteronerealty.com | 8/13/2015 12:40 AM |
| <b>#</b>     | Email Address                 | Date               |
|              | There are no responses.       |                    |
| <del>‡</del> | Country                       | Date               |
| 12           | 29926-1209                    | 7/29/2015 10:10 AM |
| 11           | 29926                         | 7/29/2015 11:15 AM |
| 10           | 29926                         | 7/29/2015 11:35 AM |
| )            | 29926                         | 7/29/2015 1:50 PM  |